

## Friday 19 June 2015 – Afternoon

## A2 GCE GEOGRAPHY

F764/01/I Geographical Skills

INSERT

Duration: 1 hour 30 minutes

# 2786354265\*

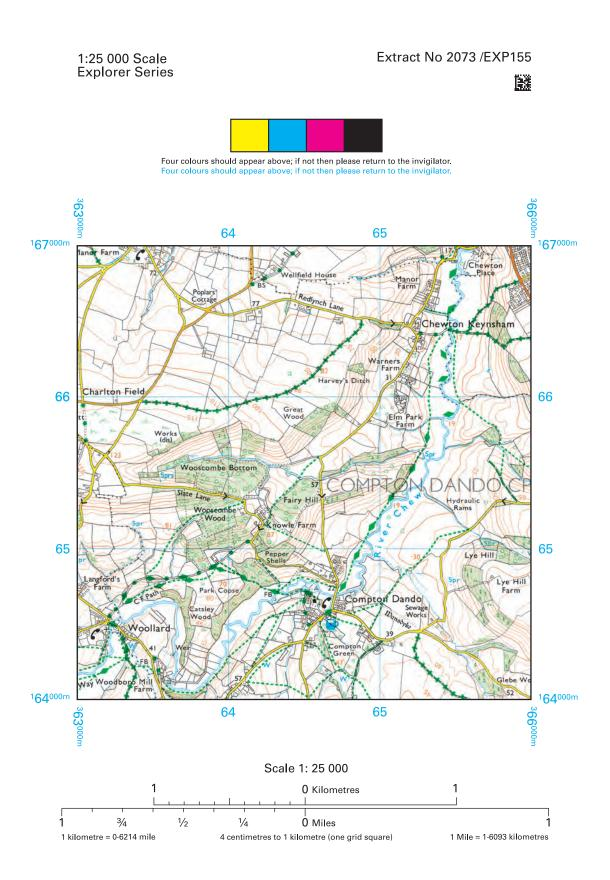
## **INFORMATION FOR CANDIDATES**

• This document consists of 8 pages. Any blank pages are indicated.

### INSTRUCTION TO EXAMS OFFICER/INVIGILATOR

• Do not send this Insert for marking; it should be retained in the centre or recycled. Please contact OCR Copyright should you wish to re-use this document.

# Fig. 1 An OS map extract of an area in which it is proposed to carry out an A level river investigation along the River Chew







#### ROADS AND PATHS

Not necessarily rights of way

A 30	Main road
B 3074	Secondary road
	Narrow road with passing places
	Road under construction
	Road generally more than 4 m wide
	Road generally less than 4 m wide
	Other road, drive or track, fenced and unfenced
$\rightarrow \rightarrow \rightarrow$	Gradient: steeper than 20% (1 in 5) 14% (1 in 7) to 20% (1 in 5)
	Path

#### PUBLIC RIGHTS OF WAY Not shown on maps of Scotland

	Footpath
	Bridleway
++++	Byway open to all traffic
	Restricted byway

#### OTHER PUBLIC ACCESS

- Other routes with public access
- National Trail / Long Distance Route; Recreational route

#### HISTORICAL FEATURES

Castle	Non-Roman
☆	Visible earthwork

#### GENERAL FEATURES

mmmmm	Slopes	СН	Clubhouse
		FB	Footbridge
+	Place of worship	PO	Post office
	Building; important building	Sch	School
		∘ W; Spr	Well; spring


#### HEIGHTS AND NATURAL FEATURES

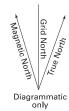
52 ·	Ground survey height		
284 ·	Air survey height		
Vertical face/cliff			
2000 2000	Loose	75 60 50	
Boulders	rock Water; m	Outcrop Scree ud	
00 8 00 00	Sand; sai	nd and shing <b>l</b> e	

• w, spi	weil, spring
VEGET	ATION
** **	Coniferous trees
00 00	Non-coniferous trees
Wa Wa	Coppice
° ° ° ° ° ° °	Orchard
0n- <sup>0n-</sup> 0n-	Scrub
.ளீட் ர எ	Bracken, heath or rough grassland

Marsh, reeds or saltings

## TOURIST AND LEISURE INFORMATION

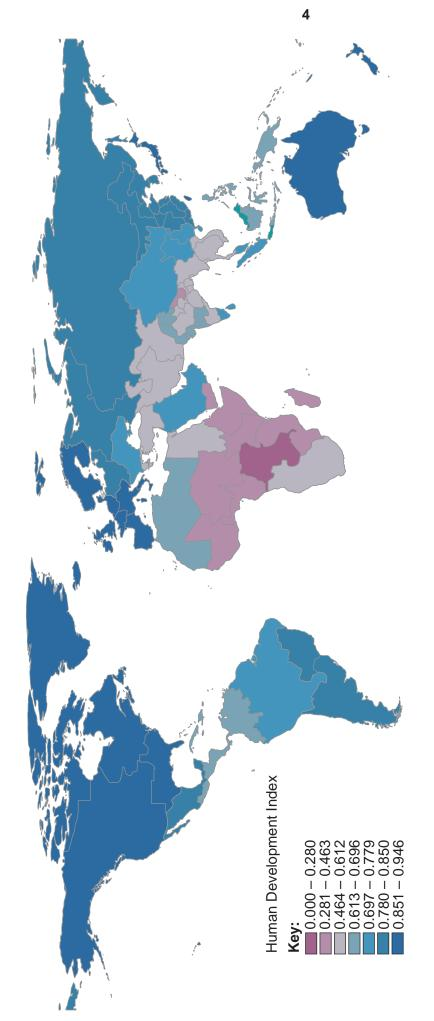




Extract produced by Ordnance Survey 2014. © Crown copyright 2011. All rights reserved.

Ordnance Survey, OS, the OS Symbol and Explorer are registered trademarks of Ordnance Survey, the national mapping agency of Great Britain. Reproduction in whole or in part by any means is prohibited without the prior written permission of Ordnance Survey. For educational use only.





Age group in years	2011 Census % of total population	% of population sampled in 2014 questionnaire
16–24	14	5
25–34	14	3
35–54	36	10
55–64	15	7
65–74	10	50
75+	11	25

## Fig. 3 Population data for an area sampled in an A level investigation

# 6

## **BLANK PAGE**

## 7

## **BLANK PAGE**



#### **Copyright Information**

OCR is committed to seeking permission to reproduce all third-party content that it uses in its assessment materials. OCR has attempted to identify and contact all copyright holders whose work is used in this paper. To avoid the issue of disclosure of answer-related information to candidates, all copyright acknowledgements are reproduced in the OCR Copyright Acknowledgements Booklet. This is produced for each series of examinations and is freely available to download from our public website (www.ocr.org.uk) after the live examination series.

8

If OCR has unwittingly failed to correctly acknowledge or clear any third-party content in this assessment material, OCR will be happy to correct its mistake at the earliest possible opportunity.

For queries or further information please contact the Copyright Team, First Floor, 9 Hills Road, Cambridge CB2 1GE.

OCR is part of the Cambridge Assessment Group; Cambridge Assessment is the brand name of University of Cambridge Local Examinations Syndicate (UCLES), which is itself a department of the University of Cambridge.